


# Geography

Year 5

## **ID:** Leeds

## Who am I and how is Leeds a part of me?

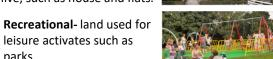




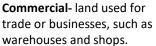
## Speak like a Geographer

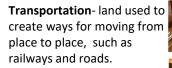
**Land use** is how land is used. There are different types of land use, including:

Residential- land used to create an area for people to live, such as house and flats.

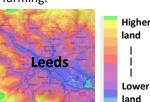


leisure activates such as parks.





Agricultural- land used for farming.





Topography is the land features of a place, such as mountains. hills, rivers or valleys.

County- an area of land which include cities and towns.

Settlements: hamlet, village, town, city



## **Locational and Place Knowledge**


The UK is divided into 92 different counties. In each of these, there are many cities. Leeds is a city in the county of West



## **Human and Physical Geography**

#### **Change and Continuity**

The land use in Leeds has changed over time. In 1838, Headingly was a small area with limited residential and commercial land use. There was a lot of agricultural land.



Headingly is now a highly populated area with a lot of commercial land.



## **Geographical Skills** and Fieldwork



#### How does the local area meet people's needs?

A survey is used to gather information. Questions can be asked to the public to find out information.

**Gathering information** – selecting appropriate questions to interview.

**Sketching and Drawing the local** area to see how land is used

Measuring – how to record your data. For example, using a tall chart to record the commercial land use.

**Collecting Audio / Visual** information – selecting from sources of information (pictures, maps) to select which ones best answer the question.

Representing information – how you present your findings to the class. You could use a presentation, a newspaper report.

#### **Previous vocabulary:**

town, city, hamlet, village, town, urban, rural, farming, mountain, river, coast, England, Ireland, Scotland, Wales, London, Cardiff, Edinburgh, Belfast.

#### **Project Questions**

Can you name 3 cities and their county in the UK? Can you name at least 3 different types of land use? What is the topography of land in Leeds? How is land used in Leeds? How has land use in Leeds changed over time?

### **Key concepts**